City of Mission Viejo Voting District Formation

February 8, 2022

Presented to the City Council and public

at a regularly scheduled meeting of the City Council



Acronyms

- Adjusted 2020 data- 2020 Decennial Census P.L. 94-171 Redistricting Data file adjusted to include the redistribution of the incarcerated persons to their last known California address as required by AB 849
- ACS- U.S. Census Bureau American Community Survey
- CA SOS- California Secretary of State
- CDP- Census Designated Place
- CDR- Center for Demographic Research
- CVAP- Citizen Voting Age Population
- P.L. 94-171- Public Law 94-171
- ROV- Registrar of Voters
- SWDB- California Statewide Database



Pre-2021 Districting Timeline

- 2017: City received letter alleging voting dilution of Hispanics and raciallypolarized voting in city elections due to the at-large system, and threatened a lawsuit unless remedies were undertaken to remedy the racially-polarized voting
- 2017: Hired demographer that facilitated districting process through data analysis and public map submission period
 - 2018: Data analysis showed racial/ethnic groups within City had different voting preferences, meaning racially-polarized voting did occur in city elections
 - This does not mean that residents, voters, candidates, council members or staff are racist. It simply means different racial/ethnic groups in the City had voting tendencies for different candidates.
 - 2018: Additional analysis showed mathematically that a Hispanicmajority district could not be created in the City



Pre-2021 Timeline (continued)

- 2017-2018: Overwhelming feedback from public was that they preferred to keep at-large voting
- 2018-2021: City tabled change to by-district elections and instead chose to pursue ranked-choice voting or cumulative voting
 - Alternate voting methods were pursued with then-California Secretary of State Alex Padilla; CA SOS response: legislative change was necessary for General Law cities, such as Mission Viejo
 - Determination in 2021 by new CA Secretary of State Shirley N. Weber: General Law cities would not be allowed to utilize ranked-choice voting or cumulative voting methods



2021-2022 Timeline

- July 13, 2021: City Council closed session report that city will no longer pursue cumulative or ranked choice voting and will move to district-based voting
- August 24, 2021: City Council meeting City Attorney summary presentation on the Voting District Formation Process
- December 14, 2021: City Council meeting and public hearing on Existing Conditions report with 2020 Census data; release of public participation kit using 2020 Census adjusted population and CVAP data; opening of public map submission period
- January 7, 2022: Hardcopy map submissions due using 2020 Census data
- January 9, 2022: Electronic map submissions due using 2020 Census data
- January 14, 2022: Submitted map packages posted online
- January 25, 2022: City Council meeting and public hearing on proposed district maps; Council-directed revisions to Plan E
- February 8, 2022: City Council meeting and public hearing on proposed maps
- February 22, 2022: City Council meeting and public hearing with possible map selection

Proposed Sequencing of Elections

- New districts would take effect for 2022 election
- Sequence with existing staggered terms of council members:
 - 2022: Three districts up for election
 - 2024: Two districts up for election
 - Consider grouping as evens and odds to keep track of which districts are up in a given cycle:
 - 1, 3 & 5 in 2022
 - 2 & 4 in 2024



Redistricting Data & Existing Conditions

- Redistricting datasets adjusted to include incarcerated persons with former addresses within each California county:
 - U.S. Census Bureau 2020 Decennial Census Public Law 94-171 Redistricting Data
 - Citizen Voting Age Population (CVAP) from U.S. Census Bureau American Community Survey 2015-2019 5-Year Estimates
- Required to use the most recent data available, including most recent Decennial Census and CVAP if it is available
- 2020 Adjusted Census Population = 93,760
- Target Council District Population = 18,752



Districting Criteria

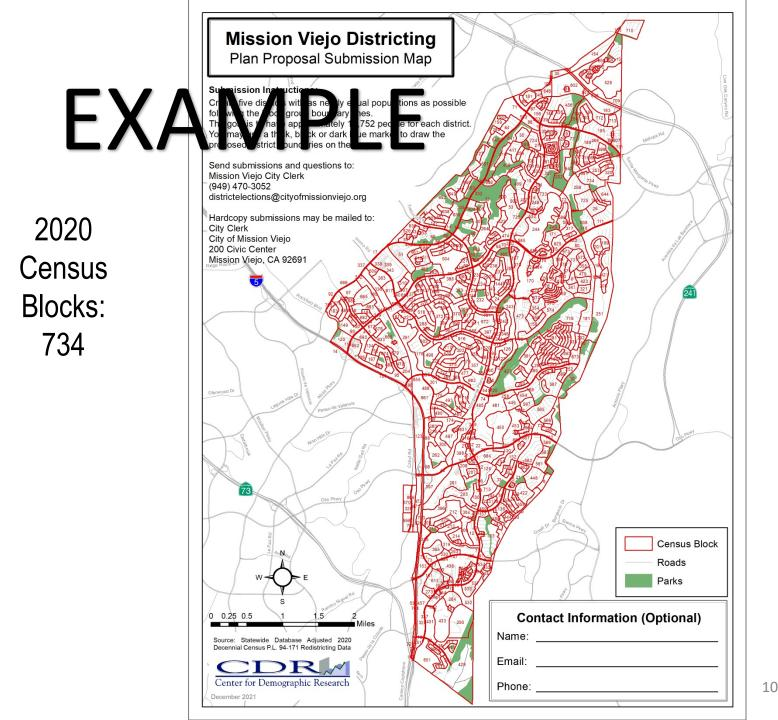
- The districts shall be nearly equal in population
- California law sets forth the following criteria in order of priority:
 - Contiguity
 - Retain geographic integrity of local neighborhoods or local communities of interest by minimizing division
 - A "community of interest" is a population that shares common social or economic interests (e.g., legislative, education, housing)
 - Neighborhoods, special districts, school districts, utility providers
 - Special zones or district sub-areas (entertainment zone, downtown, college, historic)
 - Areas with similar or common interests, issues or socio-economic characteristics
 - Easy to identify
 - Natural or built features: freeways, major roads, rivers, hills, mountains.
 - Compactness of territory



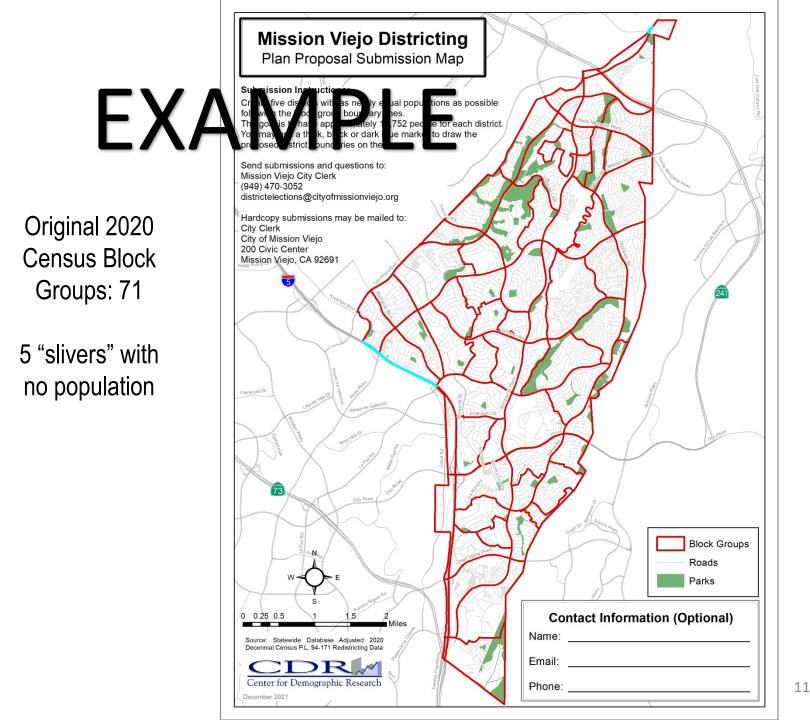
Additional Legal Requirements

- Federal Voting Rights Act of 1965
 - Maps must comply with Section 2 of the federal Voting Rights Act, which prohibits voting practices that result in a denial or abridgement of the right of any citizen of the United States to vote on account of race or color.
 - A violation of Section 2 is established if, "...based on the totality of circumstances," the challenged electoral process is "...not equally open to participation by members of a [racial minority group] in that its members have less opportunity than other members of the electorate to participate in the political process and to elect representatives of their choice."
- Fourteenth Amendment restricts use of race as the "predominant" criterion

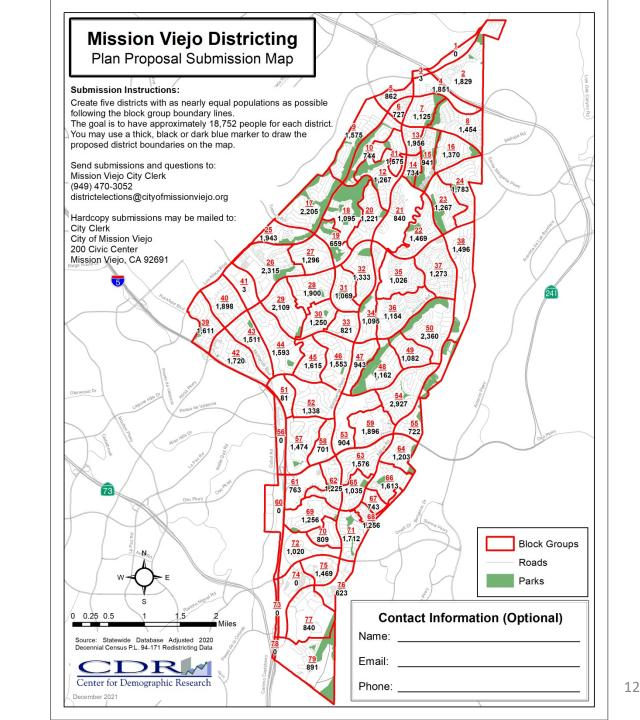




Mission Viejo



Mission Viejo



Mission

VIEIO

79 revised 2020 census block groups; merging 5 "slivers" with no population to adjacent block groups

Summary of Districting Plans

Proposal	oposal Percent Geography Spread Used	Viable?	Has at least 1 or 2 districts with CVAP share higher than city as a whole?		
	Opredu	0300		Hispanic/Latino (1+ Districts)	NH Asian (2+ Districts)
Plan A	7.05%	Block group	Yes	Yes	Yes
Plan B	1.13%	Block group	Yes	Yes	Yes
Plan C	2.46%	Block	Yes	Yes	Yes
Plan D	7.87%	Block	Yes	Yes	Yes
Plan E	4.66%	Block	Yes	Yes	Yes
Plan F	6.63%	Block group	Yes	Yes	Yes
Plan E-1	7.83%	Block	Yes	Yes	Yes

https://cityofmissionviejo.org/departments/city-clerk/districting-maps



City of Mission Viejo Redistricting Data by Race/Ethnicity

Race/Ethnicity	2020 Census Adjusted Population	2020 Census Adjusted Population 18 & Over	2015-2019 Adjusted Citizen Voting Age Population
Hispanic or Latino of any Race	19.2%	17.2%	14.0%
Non-Hispanic White	61.7%	64.5%	71.0%
Non-Hispanic Black or African- American	1.2%	1.3%	1.3%
Non-Hispanic American Indian or Alaska Native	0.1%	0.1%	0.1%
Non-Hispanic Asian	11.5%	11.9%	11.3%
Non-Hispanic Native Hawaiian or Other Pacific Islander	0.2%	0.2%	0.1%
Non-Hispanic Some Other Race	0.5%	0.5%	Not included in CVAP
Non-Hispanic Two or More Races	5.5%	4.4%	2.2%

Source: Statewide Database Adjusted 2020 Census Public Law 94-171 Redistricting Data file, Revised 9/27/2021 Statewide Database Adjusted 2015-2019 Citizen Voting Age Population, Revised 9/27/2021



Hispanic or Latino of Any Race CVAP by 2022 Proposed Plan – Number

Plan	Proposed District					
	1	2	3	4	5	
Α	1,781	1,609	1,594	2,374	2,596	
В	1,815	2,455	1,752	2,333	1,599	
С	2,633	1,699	1,824	2,147	1,651	
D	2,005	1,652	2,537	2,161	1,599	
Е	2,711	1,646	2,035	1,963	1,599	
F	2,094	2,838	1,821	1,607	1,594	
E-1	2,648	1,709	2,040	1,963	1,594	
Indicates Plan's largest CVAP share						

Range: 383



Hispanic or Latino of Any Race CVAP by 2022 Proposed Plan – Percent Share

Plan	Proposed District				
	1	2	3	4	5
Α	12.6%	10.8%	12.2%	16.4%	17.8%
В	12.3%	17.2%	12.0%	16.5%	11.8%
С	20.5%	11.7%	12.3%	13.8%	12.3%
D	14.5%	10.7%	19.4%	14.2%	11.8%
Е	21.4%	11.2%	13.6%	12.9%	11.8%
F	13.8%	20.8%	12.2%	11.3%	12.2%
E-1	21.6%	11.3%	13.2%	12.9%	12.2%

Indicates Plan's largest CVAP share



Non-Hispanic Asian CVAP by 2022 Proposed Plan – Number

Plan	Proposed District					
	1	2	3	4	5	
Α	1,714	1,528	1,705	1,788	1,317	
В	1,971	1,262	1,207	1,734	1,878	
С	1,424	1,953	1,147	1,623	1,905	
D	1,462	1,895	1,250	1,567	1,878	
Е	1,367	1,768	1,742	1,297	1,878	
F	1,833	1,166	1,885	1,463	1,705	
E-1	1,326	1,809	1,915	1,297	1,705	

Range: 183



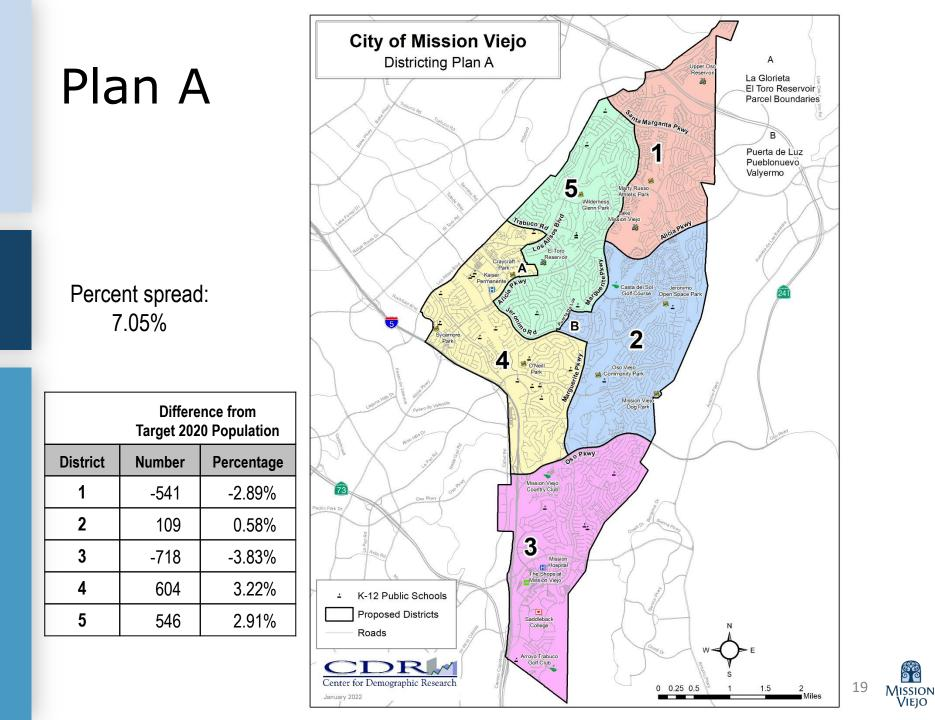
Indicates Plan's largest CVAP share

Non-Hispanic Asian CVAP by 2022 Proposed Plan – Percent Share

Plan	Proposed District				
	1	2	3	4	5
Α	12.2%	10.2%	13.1%	12.4%	9.0%
В	13.4%	8.9%	8.3%	12.3%	13.9%
С	11.1%	13.5%	7.8%	10.4%	14.2%
D	10.6%	12.3%	9.5%	10.3%	13.9%
Е	10.8%	12.0%	11.6%	8.5%	13.9%
F	12.1%	8.5%	12.6%	10.3%	13.1%
E-1	10.8%	12.0%	12.4%	8.5%	13.1%

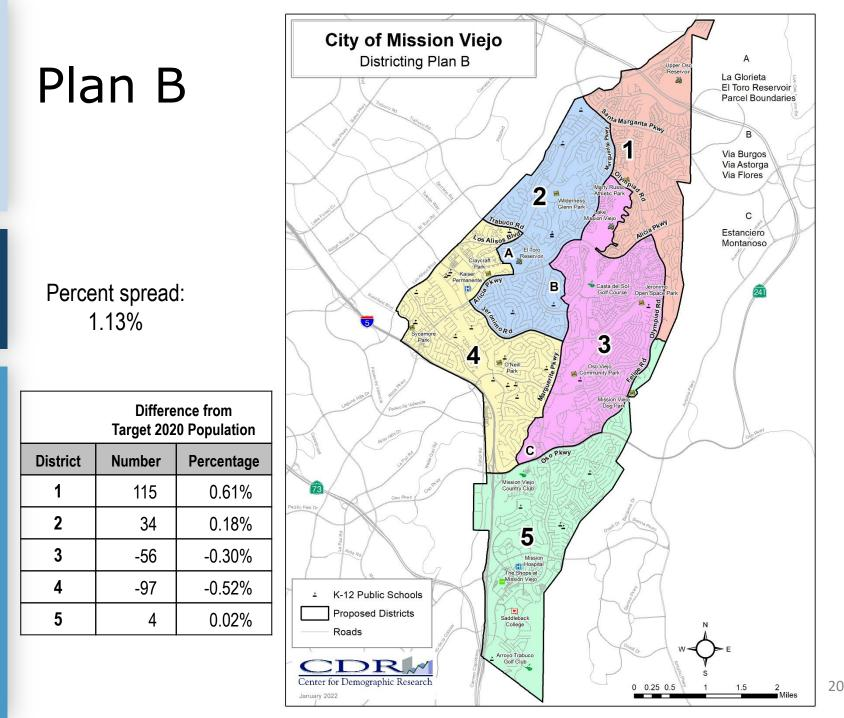
Indicates Plan's largest CVAP share



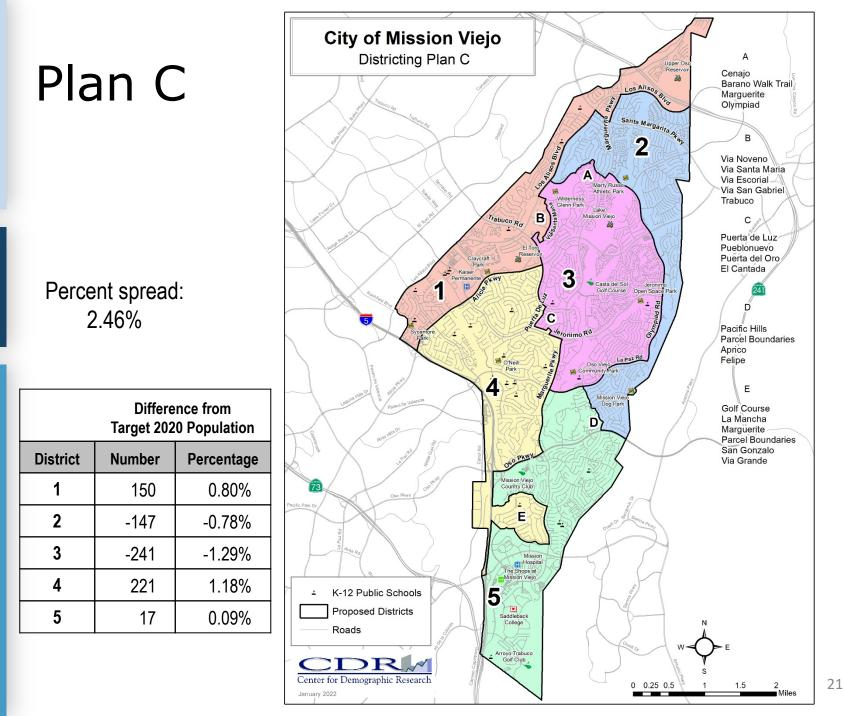


9 0 9 0

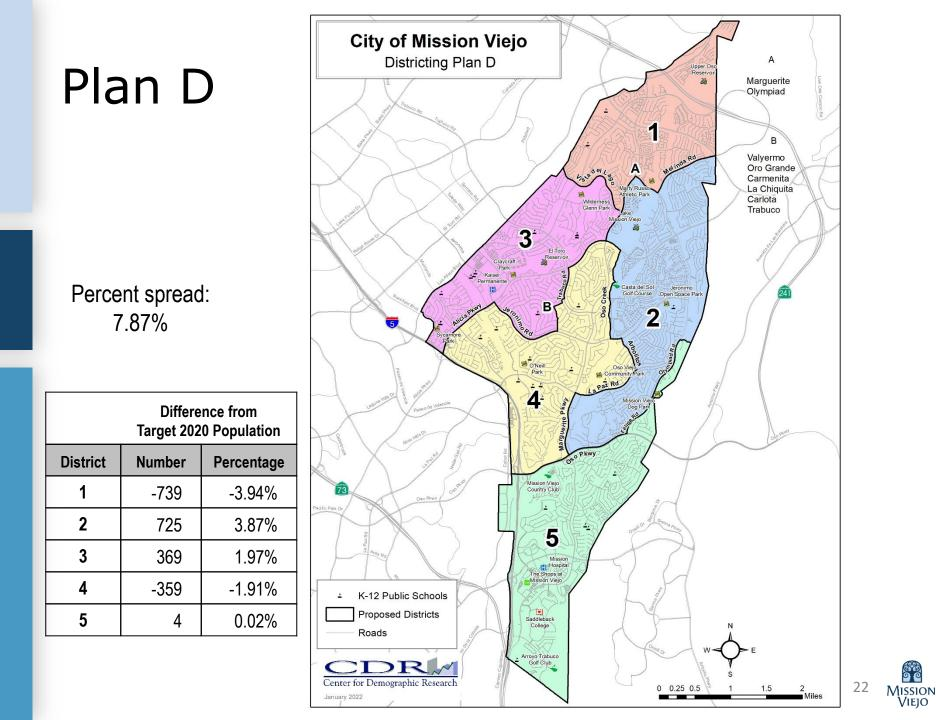
Viejo



Mission Viejo

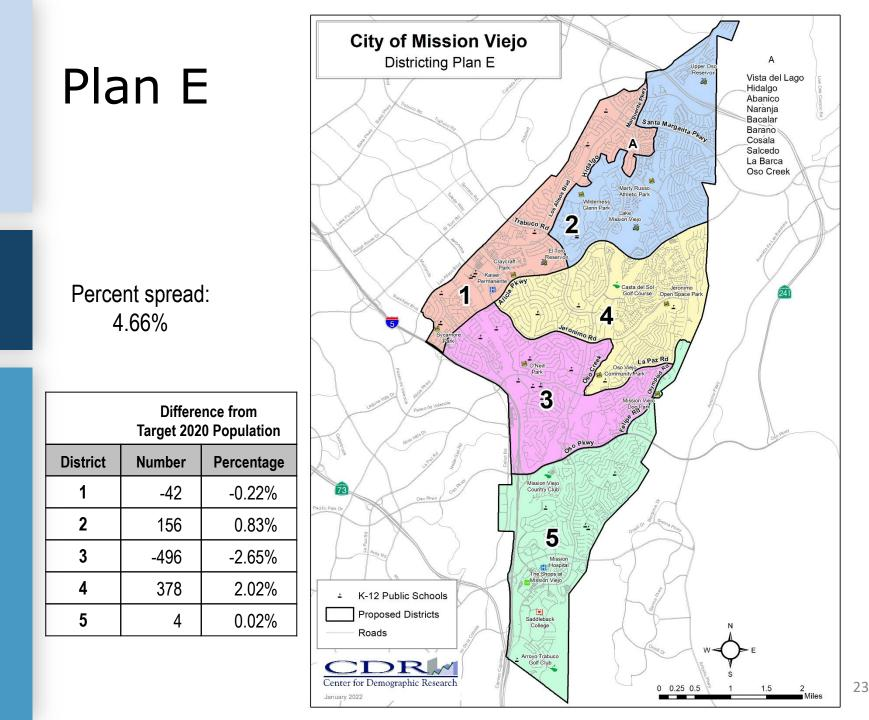






0 0 0

Viejo

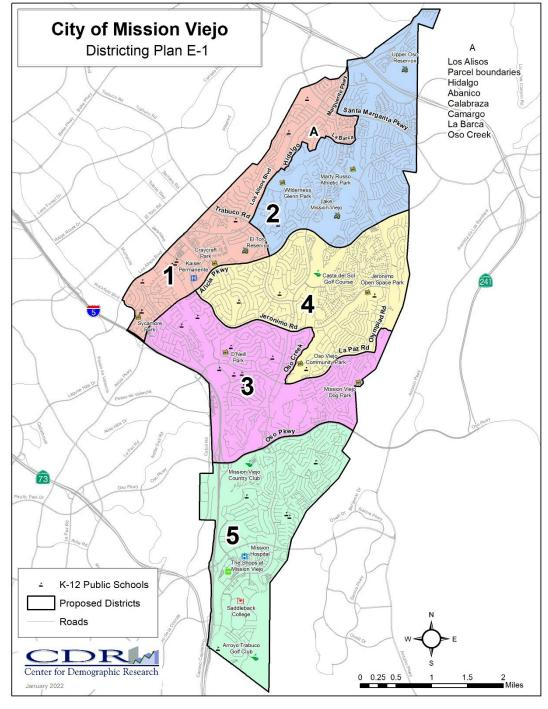




Plan E-1

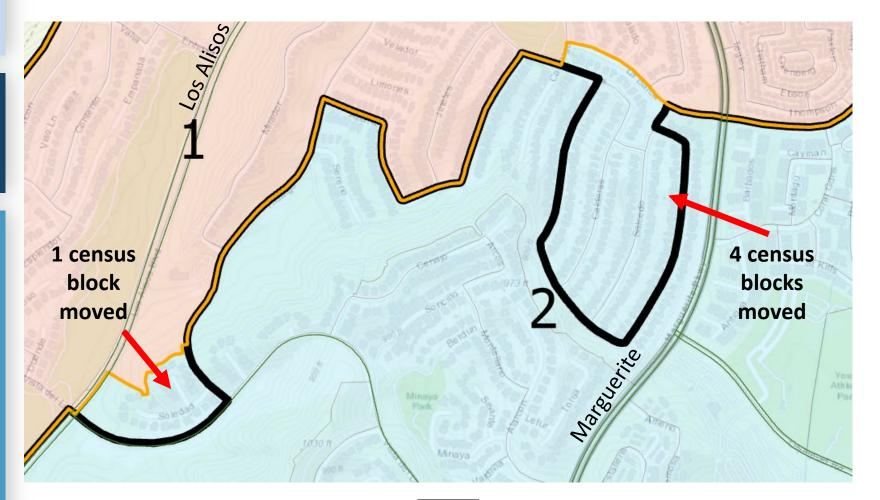
Percent spread: 7.83%

Difference from Target 2020 Population				
District	Number Percentage			
1	-636	-3.39%		
2	750	4.00%		
3	226	1.21%		
4	378	2.02%		
5	-718	-3.83%		





Plan E-1 Revision Detail District 1 to District 2

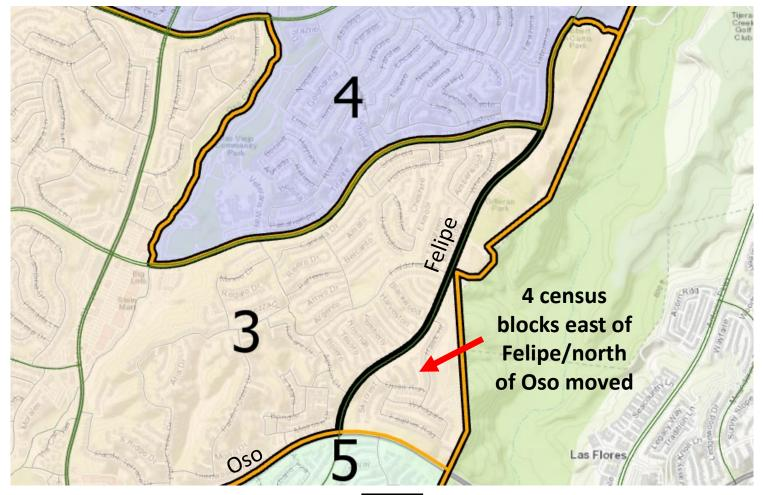








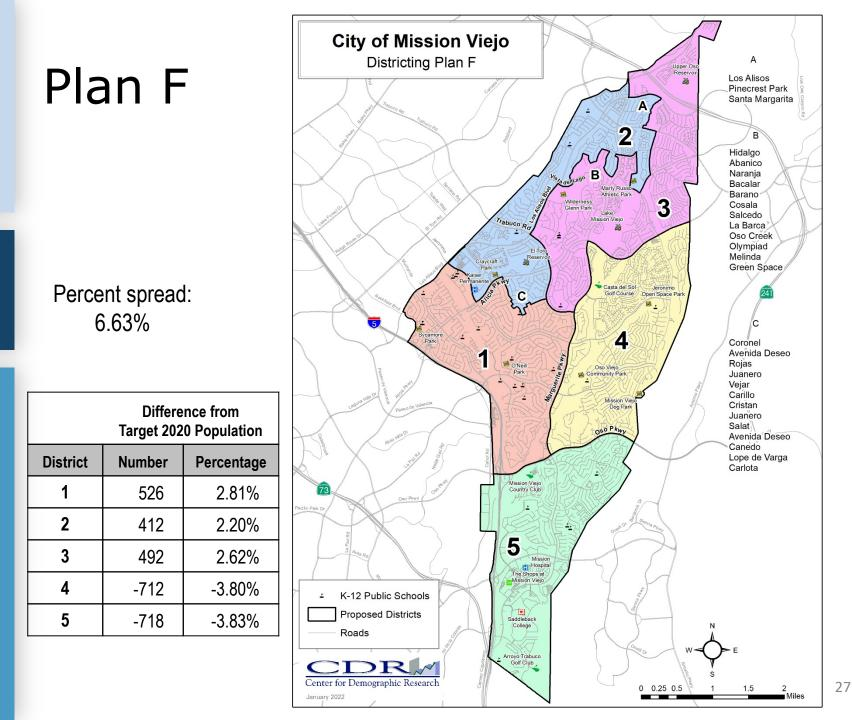
Plan E-1 Revision Detail District 5 to District 3



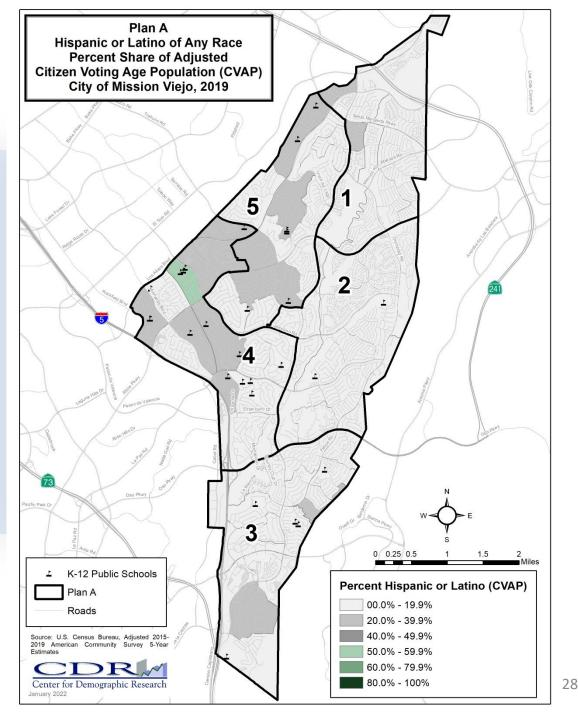


Plan E

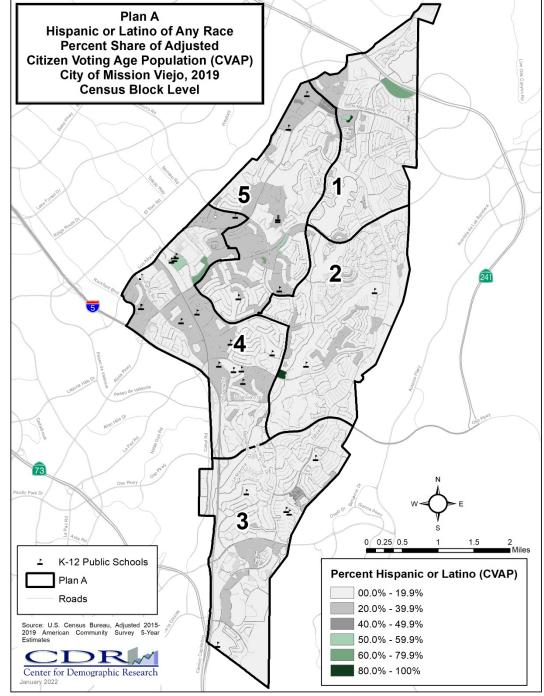




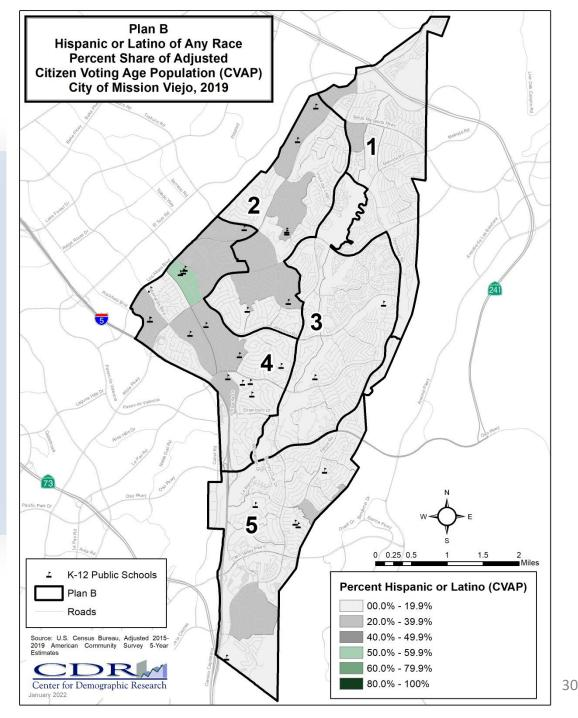
MISSION VIEJO Plan A Hispanic or Latino of Any Race (CVAP) Percent Share of Adjusted Mission Viejo Block Group Population



Mission Viejo Plan A Hispanic or Latino of Any Race (CVAP) Percent Share of Adjusted Mission Viejo Block Population

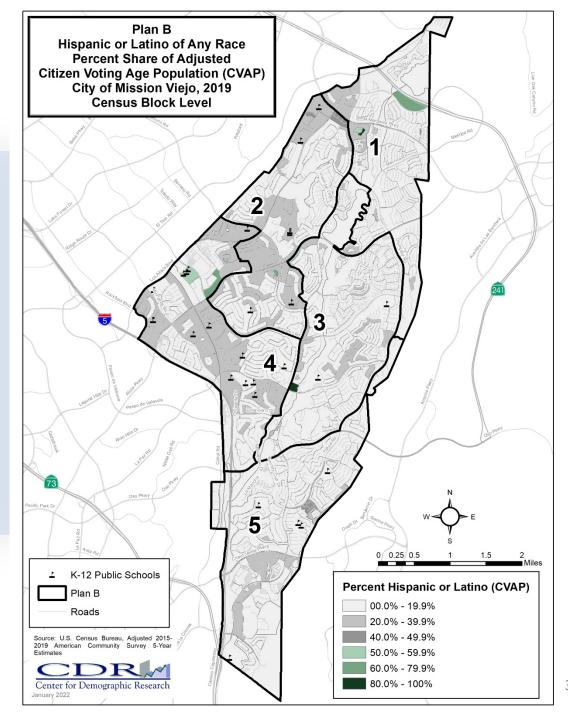


29 MISSION VIEIO Plan B Hispanic or Latino of Any Race (CVAP) Percent Share of Adjusted Mission Viejo Block Group Population

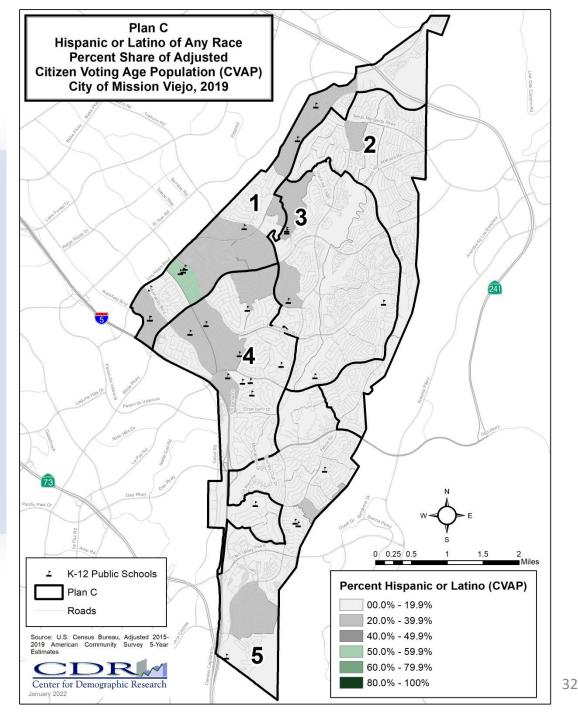




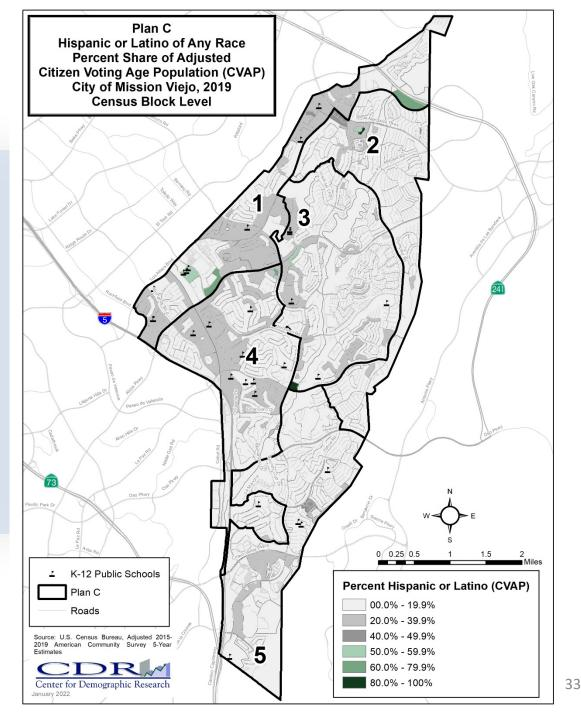
Plan B Hispanic or Latino of Any Race (CVAP) Percent Share of Adjusted Mission Viejo Block Population



31 MISSION VIEIO Plan C Hispanic or Latino of Any Race (CVAP) Percent Share of Adjusted Mission Viejo Block Group Population



MISSION VIEIO Plan C Hispanic or Latino of Any Race (CVAP) Percent Share of Adjusted Mission Viejo Block Population

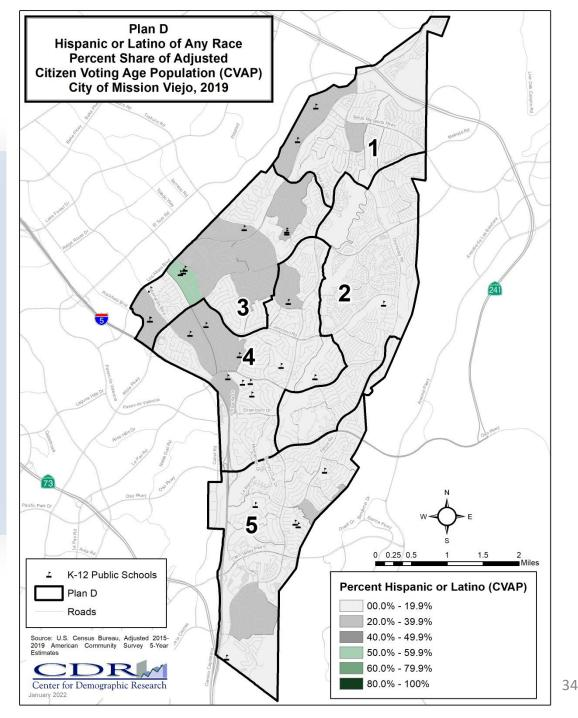


96

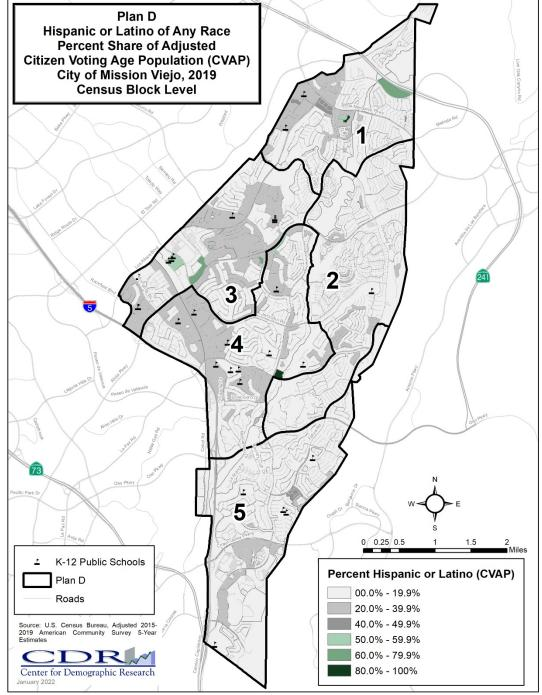
MISSION

Vieio

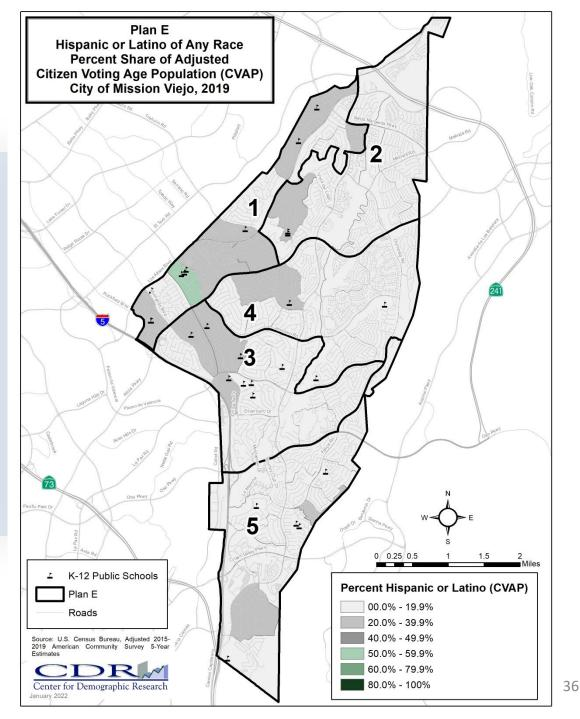
Plan D Hispanic or Latino of Any Race (CVAP) Percent Share of Adjusted Mission Viejo Block Group Population



Mission Viejo Plan D Hispanic or Latino of Any Race (CVAP) Percent Share of Adjusted Mission Viejo Block Population

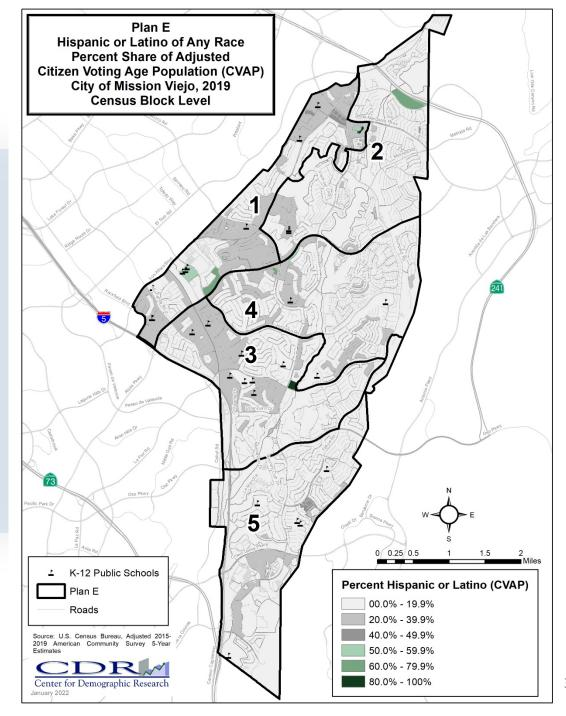


35 MISSION VIEIO Plan E Hispanic or Latino of Any Race (CVAP) Percent Share of Adjusted Mission Viejo Block Group Population

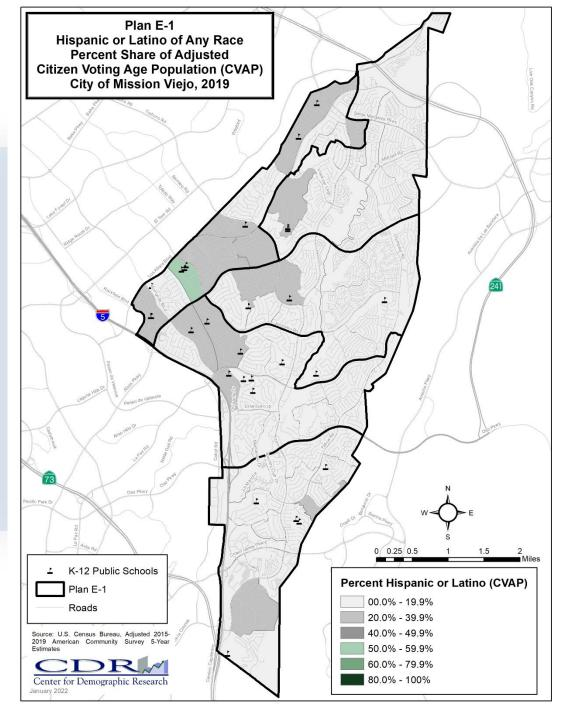




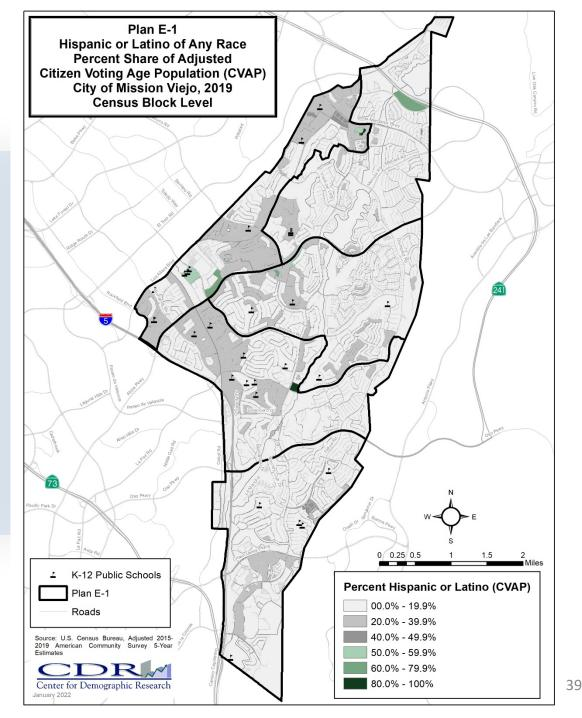
Plan E Hispanic or Latino of Any Race (CVAP) Percent Share of Adjusted Mission Viejo Block Population



37 MISSION VIEIO Plan E-1 Hispanic or Latino of Any Race (CVAP) Percent Share of Adjusted Mission Viejo Block Group Population



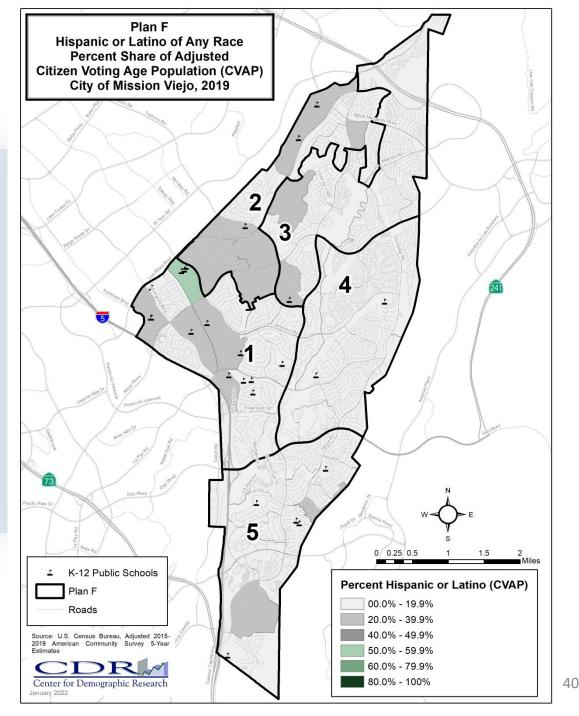
38 MISSION VIEIO Plan E-1 Hispanic or Latino of Any Race (CVAP) Percent Share of Adjusted Mission Viejo Block Population



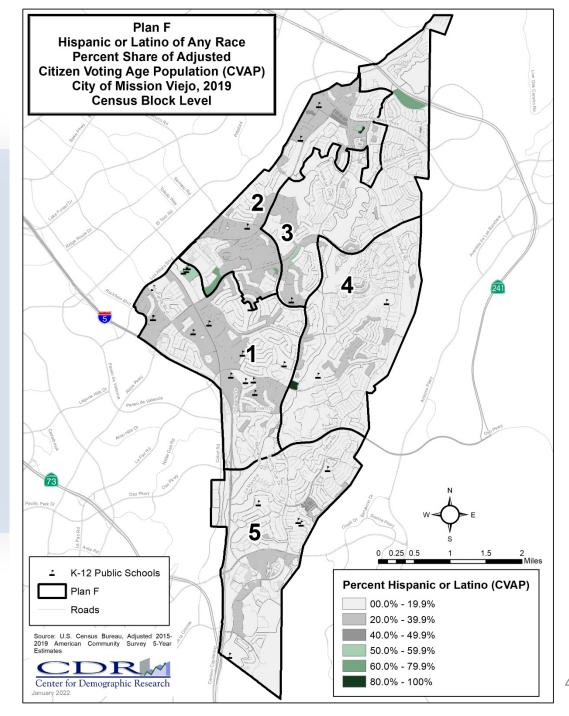
MISSION

Vieio

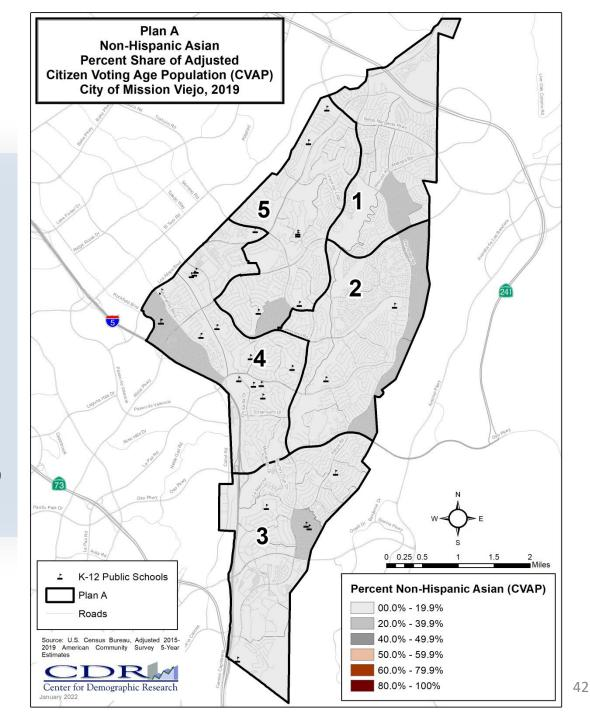
Plan F Hispanic or Latino of Any Race (CVAP) Percent Share of Adjusted Mission Viejo Block Group Population



Mission Viejo Plan F Hispanic or Latino of Any Race (CVAP) Percent Share of Adjusted Mission Viejo Block Population

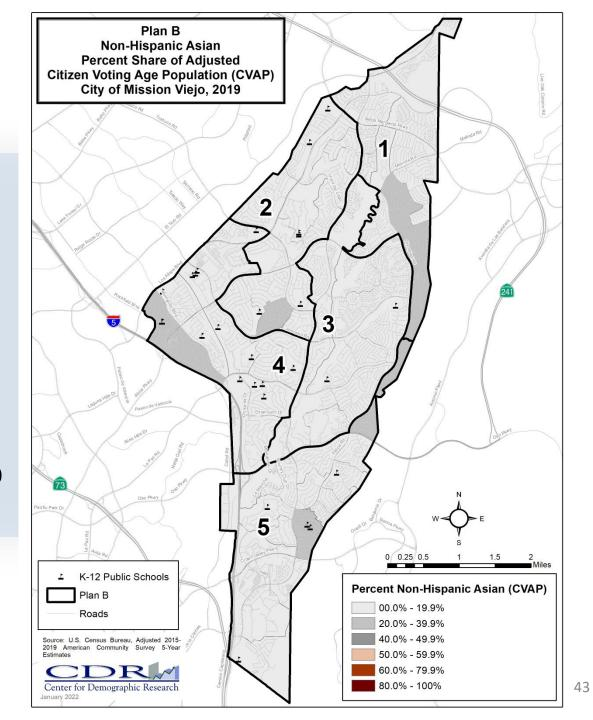


41 MISSION VIEIO Plan A Non-Hispanic Asian (CVAP) Percent Share of Adjusted Mission Viejo Block Group Population





Plan B Non-Hispanic Asian (CVAP) Percent Share of Adjusted Mission Viejo Block Group Population

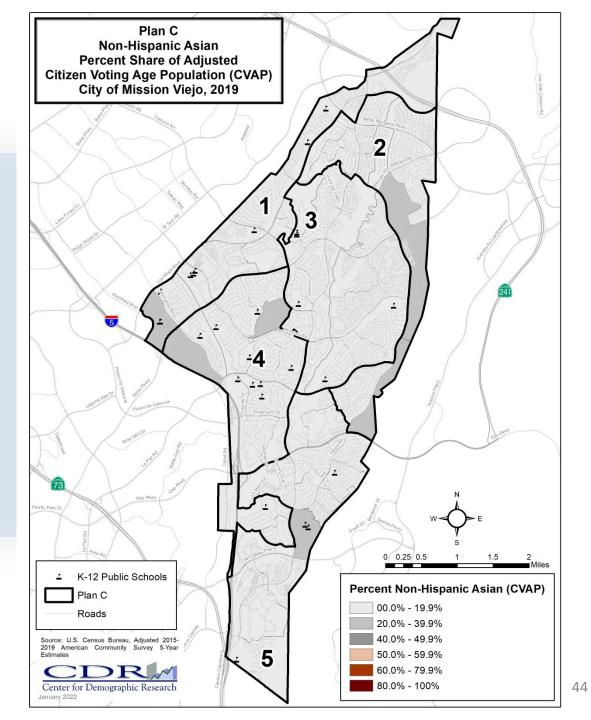


9 0 9 0

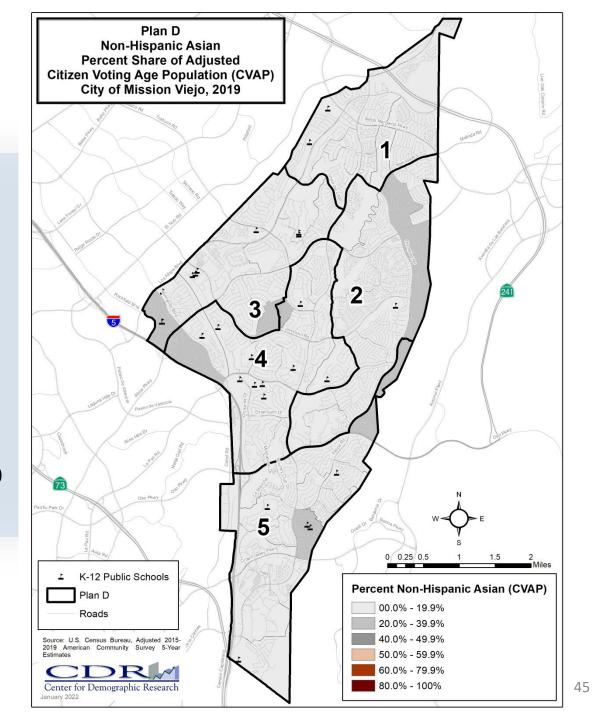
MISSION

Vieio

Plan C Non-Hispanic Asian (CVAP) Percent Share of Adjusted Mission Viejo Block Group Population

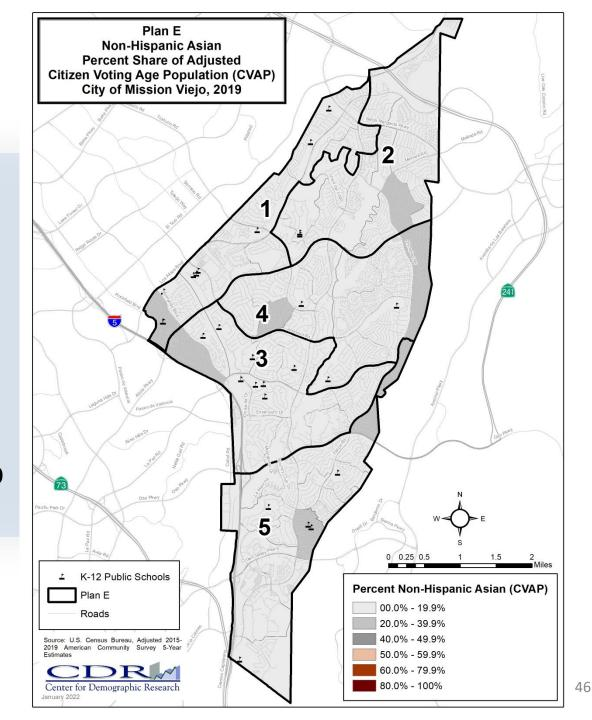


Mission Viejo Plan D Non-Hispanic Asian (CVAP) Percent Share of Adjusted Mission Viejo Block Group Population



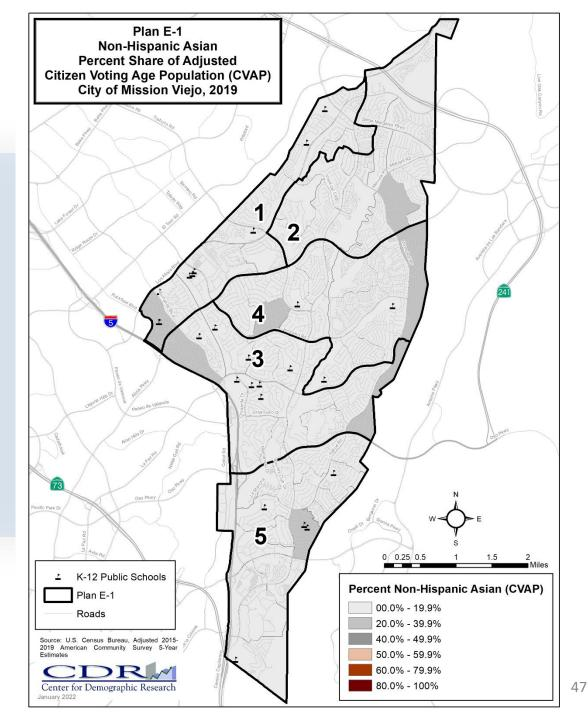


Plan E Non-Hispanic Asian (CVAP) Percent Share of Adjusted Mission Viejo Block Group Population

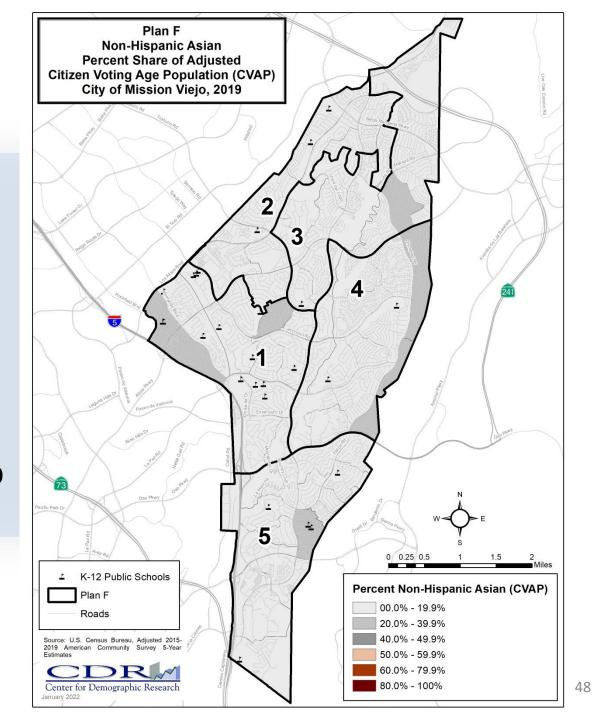




Plan E-1 Non-Hispanic Asian (CVAP) Percent Share of Adjusted Mission Viejo Block Group Population



MISSION VIEJO Plan F Non-Hispanic Asian (CVAP) Percent Share of Adjusted Mission Viejo Block Group Population



MISSION VIEJO

Comments

- Submit written input to City Clerk by:
 - Email: districtelections@cityofmissionviejo.org
 - Send or drop off hardcopy to: City Clerk, 200 Civic Center, Mission Viejo, CA 92691
- Contact City Clerk with questions @ (949) 470-3052
- Contacts:
 - City Clerk: <u>districtelections@cityofmissionviejo.org</u>
 - City Attorney: wcurley@harperburns.com
 - City Council: <u>citycouncil@cityofmissionviejo.org</u>



Timeline

- February 8, 2022- Consideration of maps, revised maps, and possible map selection
- February 22, 2022- If needed, final meeting to select map



Questions?

https://cityofmissionviejo.org/departments/city-clerk/district-voting-news

